## STRATEGIC FLOOD RISK ASSESSMENT

#### FOR THE

# DRAFT ATHENRY LOCAL AREA PLAN 2024-2030

for: Galway County Council

Áras an Chontae Prospect Hill Galway



by: CAAS Ltd.

1<sup>st</sup> Floor 24-26 Ormond Quay Upper Dublin 7



## **Table of Contents**

Section	1 Introduction and Policy Background	1
1.1	Introduction	1
1.2	The Draft Local Area Plan	1
1.3	Flood Risk and its Relevance as an Issue to the Plan	1
1.4	Flood Risk Management Policy	2
1.5	Emerging Information and Disclaimer	5
Section	2 Stage 1 SFRA - Flood Risk Identification	6
2.1	Introduction	
2.2	Drainage, Defences and Early Warning Systems	6
2.3	Other Flood Studies	
2.4	Flood Risk Indicators	7
2.5	Conclusion	9
Section	3 Stage 2 SFRA - Flood Risk Assessment	10
3.1	Introduction	
3.2	Findings and Adequacy of Existing Information and Delineation of Flood Zones	10
3.3	Flood Risk Zone Mapping	
3.4	Sensitivity to Climate Change	
3.5	Sustainable Drainage Systems and Surface Water Guidance and Strategy	11
Section	4 Flood and Drainage Provisions	14
4.1	Introduction	14
4.2	Land Use Zoning	14
4.3	Integration of provisions relating to flood risk management into the existing, al	
,	County Development Plan	
4.4 Plan	Integration of other provisions relating to flood risk management into the Dr 18	aft Local Area
4.5	Justification Test	20
Section	5 Conclusion	24

#### Appendix I

Summary of the requirements of the Flood Guidelines for land uses in Flood Zones

## Appendix II

Selection of Flood Risk Indicator Mapping and Flood Zone Mapping

## Section 1 Introduction and Policy Background

#### 1.1 Introduction

Galway County Council has prepared a new Draft Local Area Plan (LAP) for Athenry under the Planning and Development Act 2000 (as amended). The Plan sets out an overall strategy for the proper planning and sustainable development over the years 2024-2030.

This Strategic Flood Risk Assessment (SFRA) document has been prepared alongside the LAP taking into account *The Planning System and Flood Risk Management - Guidelines for Planning Authorities* (Department of the Environment, Heritage and Local Government and Office of Public Works, 2009) and Department of the Environment, Community and Local Government Circular PL 2/2014.

#### 1.2 The Draft Local Area Plan

LAPs are required to be consistent with the policies and objectives of the County Development Plan and its Core Strategy, as well as the National Planning Framework and Regional Spatial Economic Strategies.

The LAP should be read in conjunction with the Galway County Development Plan 2022-2028, which sets out the overarching development strategy for the County. Where conflicting objectives arise between the County Development Plan and the LAP, the objectives of the relevant County Development Plan shall take precedence.

The general development management standards, zoning matrix/descriptions and policies and objectives in the County Development Plan (including provisions relating to flood risk management and drainage) can be applied to the Plan area, while additional policies and objectives that are specific to Athenry are included in the LAP.

In addition, land use zoning contained within the Draft Plan has been informed by the SFRA process and associated delineation of flood risk zones. The detailed Plan preparation process undertaken by the Planning Department combined with specialist input from the SFRA process facilitated zoning that helps to avoid inappropriate development being permitted in areas of high flood risk.

#### 1.3 Flood Risk and its Relevance as an Issue to the Plan

#### 1.3.1 Flood Risk

Flooding is an environmental phenomenon and can pose a risk to human health as well as causing economic and social effects. Some of the effects of flooding are identified on Table 1.

Certain lands within the Plan area have the potential to be vulnerable to flooding and this vulnerability could be exacerbated by changes in both the occurrence of severe rainfall events and associated flooding. Local conditions such as low-lying lands and slow surface water drainage can increase the risk of flooding.

Table 1 Potential effects that may occur as a result of flooding

Tangible Effects	Intangible Human and Other Effects
Damage to buildings (houses)	Loss of life
Damage to contents of buildings	Physical injury
Damage to new infrastructure e.g. roads	Increased stress
Loss of income	Physical and psychological trauma
Disruption of flow of employees to work causing knock on effects	Increase in flood related suicide
Enhanced rate of property deterioration and decay	Increase in ill health
Long term rot and damp	Homelessness
	Loss of uninsured possessions

## 1.4 Flood Risk Management Policy

#### 1.4.1 EU Floods Directive

The European Directive 2007/60/EC on the assessment and management of flood risk aims to reduce and manage the risks that floods pose to human health, the environment, cultural heritage and economic activity. The Directive applies to inland waters as well as all coastal waters across the whole territory of the EU. The Directive requires Member States to:

- Carry out a preliminary assessment by 2011 in order to identify the river basins and associated coastal areas where potential significant flood risk exists (preliminary mapping was prepared and a list of Areas for Further Assessment finalised in 2012).
- Prepare flood extent maps for the identified areas (finalised in 2016 for inclusion in Flood Risk Management Plans see below).
- Prepare flood risk management plans focused on prevention, protection and preparedness.
   These plans are to include measures to reduce the probability of flooding and its potential consequences. These Plans were adopted in 2018.

Implementation of the EU Floods Directive is required to be coordinated with the requirements of the EU Water Framework Directive and the current National River Basin Management Plan.

#### 1.4.2 National Flood Policy

Historically, flood risk management focused on land drainage for the benefit of agricultural improvement. With increasing urbanisation, the Arterial Drainage Act, 1945, was amended in 1995 to permit the Office of Public Works (OPW) to implement localised flood relief schemes to provide flood protection for cities, towns and villages.

In line with changing national and international paradigms on how to manage flood risk most effectively and efficiently, a review of national flood policy was undertaken in 2003-2004. The review was undertaken by an Inter-Departmental Review Group, led by the Minister of State at the Department of Finance with special responsibility for the OPW. The Review Group prepared a report that was put to Government, and subsequently approved and published in September 2004 (Report of the Flood Policy Review Group, OPW, 2004).

The scope of the review included a review of the roles and responsibilities of the different bodies with responsibilities for managing flood risk, and to set a new policy for flood risk management in Ireland into the future. The adopted policy was accompanied by many specific recommendations, including:

 Focus on managing flood risk, rather than relying only flood protection measures aimed at reducing flooding;

- Taking a catchment-based approach to assess and manage risks within the whole-catchment context; and
- Being proactive in assessing and managing flood risks, including the preparation of flood maps and flood risk management plans.

#### 1.4.3 National CFRAM Programme

The national Catchment Flood Risk Assessment and Management (CFRAM) programme commenced in Ireland in 2011. The CFRAM Programme is intended to deliver on core components of the National Flood Policy, adopted in 2004, and on the requirements of the EU Floods Directive. The Programme has been implemented through CFRAM studies that have been undertaken for each of the river basin districts in Ireland.

The CFRAM Programme comprises three phases as follows:

- The Preliminary Flood Risk Assessment<sup>1</sup> (PFRA) mapping exercise, which was completed in 2012:
- The CFRAM Studies and parallel activities, with Flood Risk Management Plans finalised in 2018; and
- Implementation and Review.

The Programme provides for three main consultative stages as follows:

- Consultation for the PFRA mapping that was adopted in 2012;
- Consultation for Flood Extent mapping, that was finalised in 2016 for inclusion in Flood Risk Management Plans; and
- Consultation for Flood Risk Management Plans, that were adopted in 2018.

The OPW is the lead agency for flood risk management in Ireland. The coordination and implementation of Government policy on the management of flood risk in Ireland is part of its responsibility. The European Communities (Assessment and Management of Flood Risks) Regulations 2010 (S.I. No. 122) identifies the Commissioners of Public Works as the 'competent authority' with overall responsibility for implementation of the Floods Directive 2007/60/EC. The OPW is the principal agency involved in the preparation of CFRAM Studies.

#### 1.4.4 Flood Risk Management Guidelines

#### 1.4.4.1 Introduction

In 2009, the OPW and the then Department of the Environment and Local Government (DEHLG) published Guidelines on flood risk management for planning authorities entitled *The Planning System and Flood Risk Management - Guidelines for Planning Authorities.* The Guidelines introduce mechanisms for the incorporation of flood risk identification, assessment and management into the planning process. Implementation of the Guidelines is intended to be achieved through actions at the national, regional, local authority and site-specific levels. Planning authorities and An Bord Pleanála are required to have regard to the Guidelines in carrying out their functions under the Planning Acts.

The core objectives of the Guidelines are to:

- Avoid inappropriate development in areas at risk of flooding;
- Avoid new developments increasing flood risk elsewhere, including that which may arise from surface water run-off;
- Ensure effective management of residual risks for development permitted in floodplains;
- Avoid unnecessary restriction of national, regional or local economic and social growth;
- Improve the understanding of flood risk among relevant stakeholders; and

<sup>&</sup>lt;sup>1</sup> The PFRAs identified areas at risk of significant flooding and includes maps showing areas deemed to be at risk. The areas deemed to be most significant risk, where the flood risk that is of particular concern nationally, are identified as Areas for Further Assessment (AFAs). Tuam was identified as an AFA. The OPW has undertaken a detailed assessment on the extent and degree of fluvial flood risk for various areas in County Galway, including these AFAs, producing Flood Extent Mapping.

• Ensure that the requirements of EU and national law in relation to the natural environment and nature conservation are complied with at all stages of flood risk management.

#### 1.4.4.2 Principles of Flood Risk Management

The key principles of flood risk management set out in the flood Guidelines are to:

- Avoid development that will be at risk of flooding or that will increase the flooding risk elsewhere, where possible;
- Substitute less vulnerable uses, where avoidance is not possible; and
- Mitigate and manage the risk, where avoidance and substitution are not possible.

The Guidelines follow the principle that development should not be permitted in flood risk areas, particularly floodplains, except where there are no alternative and appropriate sites available in lower risk areas that are consistent with the objectives of proper planning and sustainable development.

Development in areas that have the highest flood risk should be avoided and/or only considered in exceptional circumstances (through a prescribed *Justification Test*) if adequate land or sites are not available in areas that have lower flood risk. Most types of development would be considered inappropriate in areas that have the highest flood risk. Only water-compatible development such as docks and marinas, dockside activities that require a waterside location, amenity open space, outdoor sports and recreation and essential transport infrastructure that cannot be located elsewhere would be considered appropriate in these areas.

#### 1.4.4.3 Stages of SFRA

The Flood Risk Management Guidelines recommend a staged approach to flood risk assessment that covers both the likelihood of flooding and the potential consequences. The stages of appraisal and assessment are:

**Stage 1 Flood risk identification** – to identify whether there may be any flooding or surface water management issues related to either the area of Regional Spatial and Economic Strategies, Development Plans and LAP's or a proposed development site that may warrant further investigation at the appropriate lower level plan or planning application levels.

**Stage 2 Initial flood risk assessment** – to confirm sources of flooding that may affect a Plan area or proposed development site, to appraise the adequacy of existing information and to scope the extent of the risk of flooding which may involve preparing flood zone maps. Where hydraulic models exist the potential impact of a development on flooding elsewhere and of the scope of possible mitigation measures can be assessed. In addition, the requirements of the detailed assessment are scoped.

**Stage 3 Detailed flood risk assessment** – to assess flood risk issues in sufficient detail and to provide a quantitative appraisal of potential flood risk to a proposed or existing development or land to be zoned, of its potential impact on flood risk elsewhere and of the effectiveness of any proposed mitigation measures.

#### 1.4.4.4 Flood Zones

Flood risk is an expression of the combination of the flood probability or likelihood and the magnitude of the potential consequences of the flood event. It is normally expressed in terms of the following relationship:

Flood risk = Likelihood of flooding x Consequences of flooding

Likelihood of flooding is normally defined as the percentage probability of a flood of a given magnitude or severity occurring or being exceeded in any given year. For example, a 1% Annual Exceedance Probability (AEP) indicates the severity of a flood that is expected to be exceeded on average once in 100 years, i.e. it has a 1 in 100 (1%) chance of occurring in any one year.

Consequences of flooding depend on the hazards associated with the flooding (e.g. depth of water, speed of flow, rate of onset, duration, wave-action effects, water quality) and the vulnerability of people, property and the environment potentially affected by a flood (e.g. the age profile of the population, the type of development and the presence and reliability of mitigation measures).

Flood zones are geographical areas within which the likelihood of flooding is in a particular range and they are a key tool in flood risk management within the planning process as well as in flood warning and emergency planning.

There are three types of flood zones defined for the purposes of the Flood Guidelines:

- **Flood Zone A** where the probability of flooding from rivers and the sea is highest (greater than 1% or 1 in 100 for river flooding or 0.5% or 1 in 200 for coastal flooding<sup>2</sup>);
- Flood Zone B where the probability of flooding from rivers and the sea is moderate (between 0.1% or 1 in 1000 and 1% or 1 in 100 for river flooding and between 0.1% or 1 in 1000 year and 0.5% or 1 in 200 for coastal flooding); and
- Flood Zone C where the probability of flooding from rivers and the sea is low (less than 0.1% or 1 in 1000 for both river and coastal flooding). Flood Zone C covers all other areas that are not in zones A or B.

A summary of the requirements of the Flood Guidelines for land uses across each of the above flood zones is provided at Appendix I.

## 1.5 Emerging Information and Disclaimer

It is important to note that compliance with the requirements of the Flood Risk Management Guidelines is currently based on emerging and best available data at the time of preparing the assessment, including Flood Risk Management Plans, which will be updated on a cyclical basis. The SFRA process for the Draft Plan is ongoing and will be updated as relevant, including to take account of any submissions made and any Material Alterations that arise during the Plan-preparation process.

Following adoption of the Plan, information in relation to flood risk may be altered in light of future data and analysis, by, for example, the OPW, or future flood events. As a result, all landowners and developers are advised that Galway County Council and their agents can accept no responsibility for losses or damages arising due to assessments of the vulnerability to flooding of lands, uses and developments. Owners, users and developers are advised to take all reasonable measures to assess the vulnerability to flooding of lands and buildings (including basements) in which they have an interest prior to making planning or development decisions.

Any future SFRAs for the Plan area or for the County will integrate other new and emerging data.

-

<sup>&</sup>lt;sup>2</sup> Coastal flooding is not relevant to the LAP

# Section 2 Stage 1 SFRA - Flood Risk Identification

#### 2.1 Introduction

Stage 1 SFRA (flood risk identification) has been undertaken in order to identify whether there may be any flooding or surface water management issues within or adjacent to zoned lands and consequently whether Stage 2 SFRA (flood risk assessment) should be proceeded to. It is reproduced in part this document.

Athenry is located within the Corrib River Basin for which the Flood Risk Management Plan for the Galway Bay South East River Basin (UOM29) has been prepared. Stage 1 SFRA is based on existing information on flood risk indicators based on historical evidence and computational models. A selection of key indicators is mapped for Athenry in Appendix II.

## 2.2 Drainage, Defences and Early Warning Systems

With regard to areas benefitting from drainage and defences (flood relief scheme works), there are various measures that have been implemented in County Galway that will contribute towards flood risk management. These include the culverting of various streams and rivers in many urban areas and embankments.

Arterial Drainage Schemes were carried out by the Office of Public Works under the Arterial Drainage Act 1945 to improve land for agricultural purposes and to mitigate flooding. Arterial drainage maintenance and monitoring of these schemes is still carried out by OPW on rivers, lakes, weirs, bridges and embankments to maintain adequate conveyance and ensure that flood waters (of varying magnitude but typically the 3-year flood) are retained in bank by lowering water levels during the growing season thus reducing waterlogging on the adjacent land during wetter periods. Various channels within the Athenry LAP area benefit from the Arterial Drainage Schemes (see Appendix II mapping).

The 2018 Flood Risk Management Plan (FRMP) for the Galway Bay South East River Basin (UOM29) identifies various general measures applicable to the catchment under "Measures Applicable for all Areas". The Plan identifies the following existing measures for the Galway Bay South East catchment in particular: Maintenance of Arterial Drainage Schemes; Maintenance of Drainage Districts; and Development of a Flood Forecasting System. For Athenry specifically, the Flood Risk Management Plan identifies that there is a relatively low level of flood risk to this community from rivers and/or the sea, and no structural flood relief measures are therefore proposed at this time. The current level of risk will be reviewed, along with all areas, on a regular basis into the future.

The provision of flood protection measures can significantly reduce flood risk. However, the Ministerial Guidelines require that the presence of flood protection structures should be ignored in determining flood zones. This is because of risks relating to failure and severe flood events that exceed design capacity (the risk of severe events is exacerbated with climate change). Notwithstanding this, new development can proceed in areas that are at elevated levels of flood risk

Prevention: Sustainable Planning and Development Management

<sup>3</sup> Under the headings of:

Prevention: Sustainable Urban Drainage Systems

Prevention: Voluntary Home Relocation

Prevention: Adaptation Planning

Prevention: Land Use Management and Natural Flood Risk Management Measures

Protection: Maintenance of Channels Not Part of a Scheme

Preparedness: Promotion of Individual and Community Resilience

Preparedness: Flood Forecasting and Warning

Preparedness: Emergency Response Planning

Preparedness: Individual Property Protection

Preparedness: Flood-Related Data Collection

subject to the Justification Test provided for by the Guidelines being passed, which takes into account proposals to manage flood risk, such as the development of defences. Although insurance can be challenging to attain in these instances.

As provided for under Plan Objective FRM 07 from the County Development Plan, it is Council policy to "Protect waterbodies and watercourses within the County from inappropriate development, including rivers, streams, associated undeveloped riparian strips, wetlands and natural floodplains. This will include protection buffers in riverine, wetland and coastal areas as appropriate". Such protection will, in combination with the direction of development within the existing footprints of settlements, safeguard flood plains from development throughout the County.

Various rivers and their banks and culverts in the area are maintained by the Office of Public Works and Galway County Council. New developments should ensure that access is preserved for the maintenance of Drainage Districts. Applications for development on land identified as benefiting land may be prone to flooding, and as such site-specific flood risk assessments may be required in these areas.

Met Éireann currently issues flood warnings for County Galway. Met Éireann, in collaboration with the OPW, is currently engaged in the establishment of a National Flood Forecasting and Warnings Service to forecast for fluvial and coastal flood events.

#### 2.3 Other Flood Studies

Other Flood Studies considered in the preparation of this assessment include:

- Flood Risk Management Plan (Galway Bay South East Basin), 2018;
- · Previous SFRAs in County Galway; and
- Regional Flood Risk Assessment for the Northern and Western Regional Spatial and Economic Strategy, 2020.

#### 2.4 Flood Risk Indicators

Indicators of flood risk that are based on historical flooding events are identified and described on Table 2. Indicators of flood risk that are based on computational models – predictive flood risk indicators – are identified and described on Table 3. A selection of the historical and predictive flood risk indicators that were considered by the SFRA are mapped at settlement level for Athenry in Appendix II.

Table 2 Historical Flood Risk Indicators

Information Source	Description	Strategic Limitations
Recorded Flood Events from the OPW	A flood event is the occurrence of recorded flooding at a given location on a given date. The flood event is derived from different types of information (reports, photographs etc.).	This dataset only provides a spot location
Recurring Flood Events	A flood event that has occurred more than once at a certain area is named a recurring flood event.	This dataset only provides a spot location
OPW Flood Extent	A flood extent is an inundated area as recorded at a certain moment in time. This layer of information includes floods recorded in 1999/2000 and 1954.	Coverage limited
Alluvium Soils	Mineral alluvial soil mapping is indicative of recurrent or significant fluvial flooding at some point in the past and was generated by Teagasc with co-operation of the Forest Service, EPA and GSI. This project was completed May 2006.	Drainage may have changed significantly since these soils were deposited.
Benefitting lands (OPW)	Benefitting lands mapping is a dataset identifying land that might benefit from the implementation of Arterial (Major) Drainage Schemes (under the Arterial Drainage Act 1945) and indicating areas of land estimated or reported to be subject to flooding or poor drainage.	Identifies broad areas - low resolution for flood risk management

Information Source	Description	Strategic Limitations
Drainage Districts (OPW)	This drainage scheme mapping dataset was prepared on behalf of the Drainage Districts (Local Authorities with statutory responsibility for maintenance under the Arterial Drainage Act, 1925). These maps identify land that might benefit from the implementation of Arterial (Major) Drainage Schemes and indicate areas of land subject to flooding or poor drainage.	Identifies large broad areas - very low resolution for flood risk management
Land Commission (OPW)	This dataset indicates areas of land defended to some degree against flooding that were formerly the responsibility of the Land Commission.	Identifies broad areas - low resolution for flood risk management
Geological Survey of Ireland (GSI) Flood Event	Probabilistic and historic groundwater flood maps available on the GSI's Groundwater Flooding Data Viewer have been prepared by Geological Survey Ireland through the 2016-2019 GWFlood Project. The Groundwater Flood Probability Maps show the probabilistic flood extent of groundwater flooding in limestone regions and are focused primarily (but not entirely) on flooding at seasonally flooded wetlands known as turloughs. The Historic Groundwater Flood Map shows the observed peak flood extents caused by groundwater in Ireland and are largely based on the winter 2015 / 2016 flood event which was the largest flood on record in many areas.	This 2015-2016 data shows surface water flooding and does not distinguish between fluvial and pluvial flooding.  There is no GSI Flood Event mapping available within the Plan area, although it indicates areas of potential surface water risk beyond the Plan area.

Table 3 Predictive	Flood Risk Indicators	
Information Source	Description	Strategic Limitations
CFRAM Study, Flood Extent Mapping, 2016	Following the undertaking of the PFRA, the OPW, through its engineering consultants and working with local authorities and other stakeholders, conducted extensive engineering assessments to better understand and detail the actual risk from flooding for areas that were at highest levels of risk. This was the subject of public consultation. The outcome of that work includes Predicted Flood Extent maps that were finalised in 2016. For fluvial flood levels, calibration and verification of the models make use of the best available data including hydrometric records, photographs, videos, press articles and anecdotal information.	Spatial spread is limited, including to the areas that are considered to be at most risk of flooding.
National Indicative Fluvial Mapping (NIFM) 2021	The PFRA indicative flood maps have now been superseded by the recently published NIFM.	Does not cover smaller sized catchments.
(11111) 2021	The OPW NIFM project has produced second generation indicative fluvial flood spatial data that are of a higher quality and accuracy to those produced for the first cycle PFRA. This project has covered 27,000 km of river reaches, separated into 37 drainage areas, consisting of 509 sub-catchments.	There is no NIFM available within the Plan area, although it indicates areas of potential risk beyond the Plan area.
GSI Predictive groundwater flood map	The predictive groundwater flood map presents the probabilistic flood extents for locations of recurrent karst groundwater flooding. It consists of a series of stacked polygons at each site representing the flood extent for specific AEP's mapping floods that are expected to occur every 10, 100 and 1000 years (AEP of 0.1, 0.01, and 0.001 respectively). The map is focussed primarily (but not entirely) on flooding at seasonally inundated wetlands known as turloughs. Sites were chosen for inclusion in the predictive map based on existing turlough databases as well as manual interpretation of SAR imagery. The mapping process tied together the observed and SAR-derived hydrograph data, hydrological modelling, stochastic weather generation and extreme value analysis to generate predictive groundwater flood maps for over 400 qualifying sites.	Not all turloughs are included in the predictive map as some sites could not be successfully monitored with SAR and/or modelled.

Information Source	Description	Strategic Limitations
OPW Preliminary Flood Risk Assessment (PFRA) Fluvial, Groundwater and Pluvial flood maps, 2012	<ul> <li>Reviewing records of floods that have happened in the past;</li> <li>Undertaking analysis to determine which areas might flood in the future, and what the impacts might be; and</li> <li>Extensive consultation with each local authorities and other Government departments and agencies.</li> <li>This assessment has considered all types of flooding, including that which can occur from rivers, the sea and estuaries, heavy rain, groundwater, the failure of infrastructure, and so on. It has also considered the impacts flooding can have on people, property, businesses, the environment and cultural assets. Further information on the purpose and development of the OPW PFRA Maps are available on <a href="https://www.floodinfo.ie">www.floodinfo.ie</a>.</li> </ul>	The PFRA is only a preliminary assessment, based on available or readily derivable information. Analysis has been undertaken to identify areas prone to flooding, and the risks associated with such flooding, but this analysis is purely indicative and undertaken for the purpose of completing the PFRA. The mapping has been developed using simple and cost-effective methods and is based on broad-scale simple analysis and may not be accurate for a specific location/use.  Pluvial flood risk is likely to be present in local areas, however; it is not taken into account in the delineation of flood zones. Furthermore, PFRA indicative pluvial maps (2012) are not considered to be reliable for the purposes of zoning or decision-making.

## 2.5 Conclusion

The information detailed above indicates elevated levels of flood risk in various locations across the town; therefore, a Stage 2 SFRA was proceeded to.

## Section 3 Stage 2 SFRA - Flood Risk Assessment

#### 3.1 Introduction

Stage 2 SFRA (flood risk assessment) has been undertaken in order to:

- Confirm the sources of flooding that may affect zoned and adjacent areas;
- Appraise the adequacy of existing information as identified by the Stage 1 SFRA; and
- Scope the extent of the risk of flooding through the preparation of flood zone maps.

## 3.2 Findings and Adequacy of Existing Information and Delineation of Flood Zones

Desk and in-field studies were undertaken taking into account the following factors:

- OPW's CFRAMS fluvial flood extent mapping (2016) and other predictive indicators;
- Historical indicators of flood risk;
- Documented Council knowledge of lands;
- The potential source and direction of flood paths from rivers and streams;
- Vegetation indicative of flood risk; and
- The locations of topographic/built features that coincide with the flood indicator related boundaries/topographical survey.

Within the annual exceedance probabilities specified by the Flood Guidelines for Flood Zones A and B, there are elevated levels of flood risk at certain areas in Athenry, as shown in Appendix II.

## 3.3 Flood Risk Zone Mapping

Flood Risk Zone maps have been produced taking into account the findings of the Stage 1 and Stage 2 SFRA desk and in field studies as identified above<sup>4</sup>.

The Flood Risk Zone map for Athenry is provided in Appendix II and identifies Flood Zone A (darker blue) and Flood Zone  $B^5$  (lighter blue). All other areas fall within Flood Zone C. As per the Guidelines, the flood zones are as follows:

- Flood Zone A where the probability of flooding from rivers is highest (greater than 1% or 1 in 100 for river flooding);
- Flood Zone B where the probability of flooding from rivers is moderate (between 0.1% or 1 in 1000 and 1% or 1 in 100 for river flooding); and
- Flood Zone C where the probability of flooding from rivers is low (less than 0.1% or 1 in 1000 for river flooding).

## 3.4 Sensitivity to Climate Change

'The Planning System and Flood Risk Management Guidelines for Planning Authorities and Technical Appendices, 2009' recommends that a precautionary approach to climate change is adopted due to the level of uncertainty involved in the potential effects. In this regard, the Guidelines recommends:

Recognising that significant changes in the flood extent may result from an increase in rainfall
or tide events and accordingly adopting a cautious approach to zoning land in these potential
transitional areas:

٠

<sup>&</sup>lt;sup>4</sup> Including taking into account predictive and historical indicators of flood risk, documented Council knowledge of lands, Council Engineer review and input into indicators and flood zones (local knowledge), the potential source and direction of flood paths from rivers and streams, vegetation indicative of flood risk and the locations of topographic/built features that coincide with the flood indicator related boundaries/topographical survey.

<sup>&</sup>lt;sup>5</sup> As identified by the Guidelines, in rivers with a well-defined floodplain or where the coastal plain is well defined at its rear, the limits of Zones A and B will virtually coincide. Zone B will only be significantly different in spatial extent from Zone A where there is extensive land with a gentle gradient away from the river or the sea.

- Ensuring that the levels of structures designed to protect against flooding such as flood defences<sup>6</sup>, land raising or raised floor levels are sufficient to cope with the effects of climate change over the lifetime of the development they are designed to protect (normally 85-100 years); and
- Ensuring that structures to protect against flooding and the development protected are capable of adaptation to the effects of climate change when there is more certainty about the effects and still time for such adaptation to be effective.

The CFRAM Programme include maps for two potential future scenarios taking account of different degrees of climate impact, the Mid-Range Future Scenario (more likely to occur over the coming decades) and the High-Range Future Scenario (less likely to occur over the coming decades). A selection of Future Scenario Mapping is provided under Appendix II of this SFRA report (including overlays with land use zoning). In compliance with the Guidelines, the Flood Zones identified by the SFRA are defined on the basis of current flood risk. The CFRAMS potential future scenarios mapping and the potential impacts of climate change, including increased rainfall intensities and increased fluvial flood flows, are required to be further taken into account at lower tiers of decision making concerning individual projects.

Flood Risk Assessments shall apply the precautionary approach recommended in the Guidelines and shall be informed by the advice on the expected impacts of climate change and the allowances to be provided for future flood risk management provided in the OPW's (2019) Flood Risk Management Climate Change Sectoral Adaptation Plan and the guidance on potential future scenarios contained therein.

## 3.5 Sustainable Drainage Systems and Surface Water Guidance and Strategy

As provided for by measures integrated into both the existing, already in force, Galway County Development Plan and the Draft Local Area Plan (including the measures reproduced at Section 4 of this report), new developments will be required to incorporate the requirement for Sustainable Urban Drainage Systems (SuDS) where appropriate. In combination, these provisions contribute towards a sustainable drainage strategy for the Plan area.

It is likely that some or all of the following SuDS techniques will be applicable to key development sites<sup>7</sup> within Athenry, including to manage surface water run-off:

- Rainwater harvesting
- Green roofs
- Infiltration systems
- Proprietary treatment systems
- Filter strips
- Filter drains
- Swales
- Bioretention systems
- Trees
- Pervious pavements
- Attenuation storage tanks
- Detention basins
- Ponds and wetlands

Each land use zoning objective, including those for opportunity sites, allows for a range of possible uses and the Local Area Plan, and associated County Development Plan, allow for a range of scales, heights, densities configurations/layouts and designs. The application of different SuDS techniques will be dependent on a combination of the site's characteristics and the development (when known) being considered.

<sup>&</sup>lt;sup>6</sup> Defended areas are highly sensitive to climate change as the likelihood of defence failure and resulting flooding increases.

Opportunity Site 1 – Cross Street, Opportunity Site 2 – Church Street and Opportunity Site 3 – Corner of Bridge Street and Abbey Row.

Because of the infinite range of land use types and associated developments and designs that could occur on sites within the Plan area under this type of Plan<sup>8</sup>, the guidance from this SFRA is to consider the full range of SUDs available, taking into account the recommendations and information provided above and below. On key development/opportunity sites, in particular, integrated and area-based provision of SuDS and green infrastructure may be appropriate in order to avoid reliance on individual site by site solutions.

Some sites, such as those for which guidance is provided for below, will pose particular challenges for SuDS. The best practice manuals cited at the end of this sub-section should be considered in determining solutions at these and other development sites.

#### At sites with high groundwater levels:

- Infiltration techniques may be particularly challenging and shallow infiltration basins or permeable pavements, may be most appropriate.
- Storage and conveyance systems need to be kept above maximum groundwater levels and membranes of appropriate robustness should be used to line any tanks
- Locating storage tanks or lined sub-base systems below the maximum likely groundwater level can cause result in flotation and structural risks

#### At sites that are steeply sloping:

- Effective utilisation of SuDS storage capacity should be considered, which can benefit from aligning with contours of roads and other structures, where these sites are terraced. Terraced car-parking areas can allow for storage of water through pervious pavements. Basins on terraces can provide open space. The runoff catchment on these sites can also be divided into smaller sub catchments.
- Velocities in swales and basins due to the steep slope can be managed by using check dams in swales or in storage layers, such as below permeable pavements.
- The possibility of infiltrating water resurfacing downslope or to increase pressure on downslope structures, such as walls, causing them to fail should be considered.

#### At sites that are very flat:

- On very flat sites, it is often not possible to construct piped drainage systems with sufficient falls to achieve minimum self-cleansing velocities. The solution can involve the use of shallow SuDS components such as swales, pervious pavements or high-capacity linear drainage channels, often dividing the site into small sub-catchments and providing local combined storage and conveyance components.
- A slight fall on any subgrade exposed to water is preferred in order to avoid ponding of water and reduction in strength in the soil due to waterlogging. If this is not possible then reduction in strength should be taken into account in the structural design of tanks or pervious pavements.
- Pumping should be a last resort and only allowable in situations where guaranteed maintenance of the pumps can be ensured.

#### At sites that include areas of floodplain:

- Notwithstanding that all storage volume should normally be provided within the development footprint, outside of the floodplain, SuDs on floodplains can be effective in managing routine rainfall/treatment for frequent events.
- SuDs should be selected and designed taking account of the likely high groundwater table
  and vulnerability to erosion during periods of high flows/water levels and SuDS should not
  reduce floodplain storage or conveyance.
- Conveyance routes should limit grading and the creation of surface features that could either reduce floodplain capacity or be washed out in a flood.
- Surface discharge from SuDS should be dispersed with point discharges minimised or eliminated.

<sup>&</sup>lt;sup>8</sup> Refer to Plan "Table 1.7.1 Land Use Matrix Table", for example, for the wide range of land uses possible at sites zoned with single land use zoning objectives.

- All SuDS within or crossing a floodplain should take full consideration of the likely influence of river water levels on the design performance. Combined probability assessments may be required.
- Siltation and subsequent clearance after a flood event has subsided should also be taken into account in the design.

SuDS are effective technologies, which aim to reduce flood risk, improve water quality and enhance biodiversity and amenity.

The systems should aim to mimic the natural drainage of the application site to minimise the effect of a development on flooding and pollution of existing waterways. SuDS include devices such as swales, permeable pavements, filter drains, storage ponds, constructed wetlands, soakways and green roofs. The integration of nature-based solutions, such as amenity areas, ecological corridors and attenuation ponds, into public and private development initiatives, is applicable within the provisions of the Plan and should be encouraged. Applications for development should take into account, as appropriate, the Department of Housing, Local Government and Heritage's (2022) "Nature-based Solutions to the Management of Rainwater and Surface Water Runoff in Urban Areas - Water Sensitive Urban Design - Best Practice Interim Guidance Document".

In some exceptional cases, and at the discretion of the Council, where it is demonstrated that SuDS devices are not feasible, approval may be given to install underground attenuation tanks or enlarged pipes in conjunction with other devices to achieve the required water quality. Such alternative measures will only be considered as a last resort. Proposals for surface water attenuation systems should include maintenance proposals and procedures.

Urban developments, both within developments and within the public realm, should seek to minimise and limit the extent of hard surfacing and paving and require the use of sustainable drainage techniques for new development or for extensions to existing developments, in order to reduce the potential impact of existing and predicted flood risk. Development proposals should be accompanied by a comprehensive SuDS assessment that addresses run-off rate, run-off quality and its impact on the existing habitat and water quality.

For larger sites (i.e. multiple dwellings or commercial units) master planning should ensure that existing flow routes are maintained, through the use of green infrastructure. In addition, where multiple individual proposals are being made SUDS should be integrated where appropriate and relevant.

All proposed development, should consider the impact of surface water flood risks on drainage design e.g. in the form of a section within the flood risk assessment (for sites in Flood Zone A or B) or part of a surface water management plan.

Pluvial flood risk is likely to be present in local areas, however; it is not taken into account in the delineation of flood zones. Furthermore, PFRA indicative pluvial maps (2012) are not considered to be reliable for the purposes of zoning or decision-making. Particular attention should be given to development in low-lying areas which may act as natural ponds for collection of run-off. The drainage design should ensure no increase in flood risk to the site, or the downstream catchment. Where possible, and particularly in areas of new development, floor levels should at an appropriate height above adjacent roads and hard standing areas to reduce the consequences of any localised flooding. Where this is not possible, an alternative design appropriate to the location may be prepared.

Further to the above, proposals for development should consider the Construction Industry Research and Information Association (CIRIA) SuDS Manual 2015 and any future update of this guidance and Greater Dublin Strategic Drainage Study documents in designing SUDS solutions, including the New Development Policy, the Final Strategy Report, the Code of Practice and "Irish SuDS: guidance on applying the GDSDS surface water drainage criteria".

## **Section 4 Flood and Drainage Provisions**

#### 4.1 Introduction

In order to comply with *The Planning System and Flood Risk Management - Guidelines for Planning Authorities* (Department of the Environment, Heritage and Local Government and Office of Public Works, 2009) and Department of the Environment, Community and Local Government Circular (*PL 2/2014*) and in order to contribute towards flood risk management within the Plan area, the measures below have been integrated into the Draft Athenry Local Area Plan and the existing, already in force, Galway County Development Plan 2022-2028.

## 4.2 Land Use Zoning

That Flood Zones identified by the SFRA were used in line with the requirements provided for by the Flood Guidelines for land uses in Flood Zones A and B.

With respect to lands which have already been developed, the potential conflict between zonings and *highly* and *less vulnerable* development (see Tables 7 and 8 in Appendix I) were avoided by applying the constrained land use approach, with blue hatched shaded zone, 'Constrained Land Use', applied on the land use zone mapping in order to differentiate that there is a flood risk issue.

To this effect, the following provisions have been integrated into the Local Area Plan:

#### **DM Guideline 1**

#### Minimum Finished Floor Levels (FFL's)

In areas of limited flood depth, the specification of the threshold and floor levels of new structures shall be raised above expected flood levels to reduce the risk of flood losses to a building, by raising floor heights within the building structure using a suspended floor arrangement or raised internal concrete platforms.

When designing an extension or modification to an existing building, an appropriate flood risk reduction measure shall be specified to ensure the threshold levels into the building are above the design flood level. However, care must also be taken to ensure access for all is provided in compliance with Part M of the Building Regulations.

Where threshold levels cannot be raised to the street for streetscape, conservation or other reasons, the design shall specify a mixing of uses vertically in buildings - with less vulnerable uses located at ground floor level, along with other measures for dealing with residual flood risk.

## Surface Water Drainage and Flooding DM Standard 2: Sustainable Drainage Systems (SuDS)

All new developments (including amendments/extensions to existing developments) will be required to incorporate 'Sustainable Urban Drainage Systems' (SuDS) as part of the development/design proposals. SuDS are effective technologies which aim to reduce flood risk, improve water quality and enhance biodiversity and amenity. The systems should aim to mimic the natural drainage of the application site to minimise the effect of a development on flooding and pollution of existing waterways.

SuDS include devices such as swales, permeable pavements, filter drains, storage ponds, constructed wetlands, soakaways and green roofs. In some exceptional cases, and at the discretion of the Council, where it is demonstrated that SuDS devices are not feasible, approval may be given to install underground attenuation tanks or enlarged pipes in conjunction with other devices to achieve the required water quality. Such alternative measures will only be considered as a last resort. Proposals for surface water attenuation systems should include maintenance proposals and procedures. Development proposals will be required to be accompanied by a comprehensive SuDS assessment that addresses run-off rate, run-off quality and its impact on the existing habitat and water quality. This approach using SuDS offers a total solution to rainwater management and is applicable in urban and rural situations. Current best practice guidance on SuDS is available from the Guidance Documents produced by the Greater Dublin Strategic Drainage Study (GDSDS).

Refer also to DM Standard 68 of the Galway County Development Plan 2022 – 2028.

## DM Standard 3: Flooding Flood Zones and Appropriate Uses

The table below indicates the types of land uses that are appropriate in each of the Flood Zones identified within the Plan area, in accordance with the 2009 Flood Risk Management Guidelines for Planning Authorities and Departmental Circular PL2/2014 (or any updated/superseding legislation or policy guidance).

Where developments/land uses are proposed that are inappropriate to the Flood Zone, then a Development Management Justification Test and site-specific Flood Risk Assessment will be required per The Planning System and Flood Risk Management Guidelines 2009 (and as updated).

Flood Zones	Overall probability	y Planning implications for land uses			
		Highly Vulnerable Development	Less Vulnerable Development	Water Compatible Development	
Flood Zone A	Highest	Inappropriate – if proposed, then Justification Test and detailed Flood Risk Assessment are required	Inappropriate – if proposed, then Justification Test and detailed Flood Risk Assessment are required	Appropriate – screen for flood risk	
Flood zone B	Moderate	Inappropriate – if proposed, then Justification Test and detailed Flood Risk Assessment are required	Inappropriate due to climate change — if proposed, then Justification Test and detailed Flood Risk Assessment are required	Appropriate – screen for flood risk	
Flood Zone C	Lowest	Appropriate - detailed Flood Risk Assessment may be required	Appropriate - detailed Flood Risk Assessment may be required	Appropriate – screen for flood risk	

**Table 3 Flood Zones Planning Implications** 

Refer to Flood Risk Management Guidelines 2009 and 'SFRA for the Athenry Local Area Plan 2024-2030' for additional detail:

- Highly Vulnerable Development Houses, schools, hospitals, residential institutions, emergency services, essential infrastructure, etc.
- Less Vulnerable Development Economic uses (retail, leisure, warehousing, commercial, industrial, nonresidential institutions, etc.), land and buildings used for agriculture or forestry, local transport infrastructure, etc.
- Water Compatible Development Docks, marinas, wharves, water-based recreation and tourism (excluding sleeping accommodation), amenity open space, sports and recreation, flood control infrastructure, etc.

Refer also to DM Standard 68 in the Galway County Development Plan 2022 – 2028.

Further to the above, following public display of the Draft Plan and associated documents, the following clarifications to the meanings of Land Use Zoning Objectives were added to the "General Notes on Land Use Zoning Matrix" under Table 1.7.1 "Land Use Matrix" of the Plan:

- 6. \*1 T, OS, CF and C2 See also *Flood Risk Management*, Policy Objectives below and DM Standard 68 of the GCDP 2022 2028.
  - Notwithstanding the Open Space/Recreation and Amenity zoning, this zone's proposed uses must comply with *The Planning System & Flood Risk Guidelines* (2009) (or updated). A Justification Test may be required as set out in said guidelines.
- I. Uses for lands to the west and north of Athenry Castle zoned "T Tourism" shall be limited in areas at elevated risk of flooding, as per the Flood Risk Management Guidelines, as follows;
  - a. In Flood Zone A, uses shall be limited to water compatible uses;
  - b. In Flood Zone B, uses shall be limited to less-vulnerable and water compatible uses (as per the Flood Risk Management Guidelines);

These limitations shall take primacy over any related provision relating to the land use zoning matrix.

II. Use for land to north of R348 zoned "CF Community Facilities" shall be limited in areas at elevated risk of flooding, as per the Flood Risk Management Guidelines, as follows:

• In Flood Zone B, uses shall be limited to less vulnerable and water compatible uses (as per the Flood Risk Management Guidelines);

These limitations shall take primacy over any related provision relating to the land use zoning matrix.

- III. Uses for lands to north of R348 zoned "C2 Commercial/Mixed Uses" shall be limited in areas at elevated risk of flooding, as per the Flood Risk Management Guidelines, as follows:
  - In Flood Zone A, uses shall be limited to water compatible uses;
  - In Flood Zone B, uses shall be limited to less vulnerable and water compatible uses (as per the Flood Risk Management Guidelines);

These limitations shall take primacy over any related provision relating to the land use zoning matrix.

7. No specific land uses are attributed to the Constrained Land Use zone as this zone reflects existing development within Flood Zones A/B. For guidance on uses/development appropriate in this zone, please refer to Policy Objective ASP 64 below and DM Standard 68 of the GCDP 2022 – 2028, associated flood maps and *The Planning System & Flood Risk Guidelines*, including Departmental *Circular PL2/2014*.

# 4.3 Integration of provisions relating to flood risk management into the existing, already in force, Galway County Development Plan

Provisions relating to flood risk management, including the following, have also been integrated into the Galway County Development Plan 2022-2028:

#### Table 4 County Development Plan Provisions relating to Flood Risk Management

#### Provision

Policy Objectives Flood Risk Management

FL 1 Flood Risk Management Guidelines It is the policy objective of Galway County Council to support, in co-operation with the OPW, the implementation of the EU Flood Risk Directive (2007/60/EC), the Flood Risk Regulations (SI No. 122 of 2010) and the DEHLG/OPW publication The Planning System and Flood Risk Management Guidelines (2009) (and any updated/superseding legislation or policy guidance) and Department Circular PL2/2014 or any updated / superseding version.

FL 2 Flood Risk Management and Assessment

Comply with the requirements of the DoEHLG/OPW The Planning System and Flood Risk Management Guidelines for Planning Authorities and its accompanying Technical Appendices Document 2009 (including any updated/superseding documents). This will include the following:

- (a) Avoid, reduce and/or mitigate, as appropriate in accordance with the Guidelines;
- (b) Development proposals in areas where there is an identified or potential risk of flooding or that could give rise to a risk of flooding elsewhere will be required to carry out a Site-Specific Flood Risk Assessment, and justification test where appropriate, in accordance with the provisions of The Planning System and Flood Risk Management Guidelines 2009 (or any superseding document): Any flood risk assessment should include an assessment of the potential impacts of climate change, such as an increase in the extent or probability of flooding, and any associated measures necessary to address these impacts;
- (c) Development that would be subject to an inappropriate risk of flooding or that would cause or exacerbate such a risk at other locations shall not normally be permitted;
- (d) Galway County Council shall work with other bodies and organisations, as appropriate, to help protect critical infrastructure, including water and wastewater, within the County, from risk of flooding.

FL 3 Principles of the Flood Risk Management Guidelines

- The Planning Authority shall implement the key principles of flood risk management set out in the Flood Risk Management Guidelines as follows:
- (a) Avoid development that will be at risk of flooding or that will increase the flooding risk elsewhere, where possible;
- (b) Substitute less vulnerable uses, where avoidance is not possible; and
- (c) Mitigate and manage the risk, where avoidance and substitution are not possible.

Development should only be permitted in areas at risk of flooding when there are no alternative, reasonable sites available in areas at lower risk that also meet the objectives of proper planning and sustainable development. Vulnerable development in areas which have the highest flood risk should be avoided and/or only considered in exceptional circumstances (through a prescribed Justification Test) if adequate land or sites are not available in areas which have lower flood risk

FL 4 Flood Relief Schemes

The Planning Authority shall support and co-operate with the Office of Public Works (OPW) in the delivery of Flood Relief Schemes.

FL 5 Catchment Planning

The Planning Authority will support the OPW'S CFRAM Programme and catchment-based Flood Planning Groups, especially where catchments go beyond the Council's administrative boundary, in the development and implementation of catchment-based strategies for the management of flood risk - including those relating to storage and conveyance.

FL 6 Surface Water Drainage and Sustainable Drainage Systems (SuDs)

#### **Provision**

Maintain and enhance, as appropriate, the existing surface water drainage system in the County. Ensure that new developments are adequately serviced with surface water drainage infrastructure and promote the use of Sustainable Drainage Systems in all new developments. Surface water run-off from development sites will be limited to pre-development levels and planning applications for new developments will be required to provide details of surface water drainage and sustainable drainage systems proposals.

FL 7 Protection of Waterbodies and Watercourses

Protect waterbodies and watercourses within the County from inappropriate development, including rivers, streams, associated undeveloped riparian strips, wetlands and natural floodplains. This will include protection buffers in riverine, wetland and coastal areas as appropriate.

FL 8 Flood Risk Assessment for Planning Applications and CFRAMS

"Protect Flood Zone A and Flood Zone B from inappropriate development and direct developments/land uses into the appropriate Flood Zone in accordance with The Planning System and Flood Risk Management Guidelines for Planning Authorities 2009 (or any superseding document) and the guidance contained in Development Management Standard 69.

Site-specific Flood Risk Assessment (FRA) is required for all planning applications in areas at elevated risk of flooding, even for developments appropriate to the particular flood zone. The detail of these site-specific FRAs will depend on the level of risk and scale of development. A detailed site-specific FRA should quantify the risks, the effects of selected mitigation and the management of any residual risks. The Planning Authority shall have regard to the results of any CFRAM Studies in the assessment of planning applications.

Development proposal will need to be accompanied by a Development Management Justification Test in addition to the site-specific Flood Risk Assessment.

Where only a small proportion of a site is at risk of flooding, the sequential approach shall be applied in site planning, in order to seek to ensure that no encroachment onto or loss of the flood plain occurs and/or that only water compatible development such as Open Space would be permitted for the lands which are identified as being at risk of flooding within that site.

In Flood Zone C, where the probability of flooding is low (less than 0.1%, Flood Zone C), site-specific Flood Risk Assessment may be required and the developer should satisfy themselves that the probability of flooding is appropriate to the development being proposed.

In addition to the County Plan SFRA datasets (including the Flood Zones, CFRAMS mapping, historical and predictive groundwater mapping, predictive pluvial mapping and historical flood risk indicator mapping, such as the Benefitting Lands mapping), new and emerging datasets (such as the OPW's National Fluvial Mapping that will supersede existing PFRA fluvial mapping for catchments greater than 5km2) must be consulted by prospective applicants for developments and will be made available to lower-tier Development Management processed in the Council. Applications for developments in coastal areas and associated assessments shall also consider wave overtopping and coastal errosion.

FL 9 SFRA of Lower Tier Plans

Lower tier plans shall undertake SFRA (Strategic Flood Risk Assessment) in compliance with the Flood Risk Management Guidelines.

FL 10 SFRA/FRA and Climate Change

SFRAs and site-specific FRAs shall provide information on the implications of climate change with regard to flood risk in relevant locations. The 2009 OPW Draft Guidance on Assessment of Potential Future Scenarios for Flood Risk Management (or any superseding document) shall be consulted with to this effect.

FL 11 FRA and Environmental Impact Assessment (EIA)

Flood risk may constitute a significant environmental effect of a development proposal that in certain circumstances may trigger a subthreshold EIA. FRA should therefore be an integral part of any EIA undertaken for projects within the County. FL 12 Inland Fisheries

It is a policy objective of the Planning Authority to consult, where necessary, with Inland Fisheries Ireland, the National Parks and Wildlife Service and other relevant agencies in the construction of flood alleviation measures in County Galway.

FL 13 CFRAM

It is a policy objective of the Planning Authority to take account of and incorporate into local planning policy and decision making, including possible future variations to this plan, CFRAM measures that may be published in the future, including planned investment measures for managing and reducing flood risk.

FL 14 Flood Vulnerable Zones

It is a policy objective of the Planning Authority to ensure that applications pertaining to existing developments in flood vulnerable zones provide details of structural and non-structural risk management measures to include, but not be limited to specifications of the following floor levels, internal layout, flood resilient construction, flood resistant construction, emergency response planning, access and egress during flood events.

FL 15 Flood Risk Management

Ensure each flood risk management activity is examined to determine actions required to embed and provide for effective climate change adaptation as set out in the OPW Climate Change Sectoral Adaptation Plan for Flood Risk Management applicable at the time.

FL 16 Benefitting Land

Applications for development on land identified as benefitting land may be prone to flooding, and as such site-specific flood risk assessments may be required in these areas.

FL 17 Consultation with OPW

Consult with the OPW in relation to proposed developments in the vicinity of drainage channels and rivers for which the OPW are responsible and retain a strip on either side of such channels where required, to facilitate maintenance access thereto. In addition, promote the sustainable management and uses of water bodies and avoid culverting or realignment of these features.

FL 18 Inappropriate Development on Flood Zones

Where a development/land use is proposed within any area subject to this objective the development proposal will need to be accompanied by a detailed hydrological assessment and robust SUDS design which demonstrates the capacity to withstand potential flood events to maintain water quality and avoid potential effects to ecological features.

- Any development proposals should be considered with caution and will be required to comply with The Planning System and Flood Risk Management Guidelines for Planning Authorities/Circular PL2/2014 & the associated Development Management Justification Test.
- Climate Change should be duly considered in any development proposal.
- Protect the riparian zones of watercourse systems throughout the plan area through a general 10 metre protection buffer from rivers within the plan area as measured from the near riverbank, (this distance may be increased and decreased on a site by site basis, as appropriate).
- Any development proposals submitted for this site will require a detailed ecological report (s), carried out by suitably qualified personnel for the purposes of informing Appropriate Assessment Screening by Galway County Council, the competent authority.
- The relevant lands will be outlined and flagged with a symbol on the land use zoning map and on the GIS system of Galway County Council so that staff and the public are aware of the special conditions/constraints attached.
- · A briefing will be provided to relevant staff within Galway County Council on the special conditions and constraints on relevant lands.

## 4.4 Integration of other provisions relating to flood risk management into the Draft Local Area Plan

Further to the measures relating to land use zoning integrated into the LAP (see Section 4.2 above) and those already in force through the Galway County Development Plan 2022-2028 (see Section 4.3 above), a number of other measures relating to flood risk and drainage have been integrated into the Draft Local Area plan as detailed on Table 5 below. In combination, these provisions contribute towards a sustainable drainage strategy for the Plan area (see also Section 3.5 of this document).

#### Table 5 Draft Local Area Plan Provisions relating to Flood Risk Management

#### Provision

#### ASP 3 Environmental Assessment

To require the preparation and assessment of all planning applications in the plan area to have regard to the information, data and requirements of the Appropriate Assessment Natura Impact Report, SEA Environmental Report and Strategic Flood Risk Assessment Report that accompany this LAP.

#### ASP 24 Open Space, Recreation and Amenity

Promote the sustainable management, use and/or development, as appropriate, of open space/recreation and amenity lands. This will include:

- a) Development of open spaces and recreational activities, in accordance with best practice and on suitable lands with adequate access to the local community;
- b) Existing open space, sports and recreational facilities should be retained unless it can be demonstrated to the satisfaction of Galway County Council that these uses are surplus to requirements of the local community or are to be replaced by an equivalent or better provision:
- c) Appropriate management and use of any flood risk areas within the OS zone to avoid, reduce and/or mitigate, as appropriate, the risk and potential impact of flooding;
- d) Appropriate management and use of any areas of high biodiversity value;
- e) Tourism;
- f) Encourage and assist the development of the tourist potential within Athenry in a manner that protects the architectural, archaeological and cultural significance of the town and its environs in a sustainable manner.

#### ASP 35 Green Network and the Landscape

Support the development of a network of amenities, open spaces and natural areas that support biodiversity, that incorporate existing landscape features such as local rivers, streams, trees, stone walls and hedgerows, that provide pedestrian and cycling linkages and active and passive recreation opportunities, that help to structure and provide relief from the built environment and that can provide areas for surface water attenuation and flood risk management.

#### ASP 61 Climate Change and Local Renewable Energy Sources

Promote and encourage development which is resilient to climate change by ensuring that development proposals demonstrate sustainable design principles for new buildings/ services/site including:

- a) Measures such as green roofs and green walls to reduce internal overheating and the urban heat island effect;
- b) Ensuring the efficient use of natural resources (including water) and making the most of natural systems both within and around buildings;
- c) Minimising pollution by reducing surface water runoff through increasing permeable surfaces and use of Sustainable Drainage Systems (SuDS);
- d) Reducing flood risk, damage to property from extreme events-residential, public and commercial;
- e) Reducing risks from temperature extremes and extreme weather events to critical infrastructure such as roads, communication networks, the water/drainage network, and energy supply;
- f) Promoting and protecting biodiversity and green infrastructure.

#### ASP 65 Constrained Land Use

To facilitate the appropriate management and sustainable use of Flood Risk within the zoning plan area. This zoning indicates where the Plan Making Justification Test may need to be applied and as such can limit new development, while recognising that existing development uses within these zones may require small scale development, as outlined below, over the life of the Local Area Plan, which would contribute towards the compact and sustainable urban development of the town. New development will generally be limited to water-compatible uses in Flood Zone A, and less vulnerable or water compatible uses in Flood Zone B, and a detailed site-specific Flood Risk Assessment will be required in these areas. The underlying zoning or the existing permitted uses may be deemed to be acceptable in principle, however within Flood Zone A/B development is typically limited to extensions, renovations and change of use. Infill highly vulnerable development and demolition and reconstruction can only take place in Flood Zone C. Less vulnerable development in Flood Zone B will also need to be considered carefully. These aspects are assessed on a case by case basis under the application of the Plan Making Justification Test and as supported by specific objectives in the written statement.

Where the Justification Test is passed there is also a requirement for a detailed Flood Risk Assessment at Development Management stage. The FRA should be carried out in accordance with The Planning System and Flood Risk

#### ASP 66 Flood Risk Management Guidelines

It is the policy objective of Galway County Council to support, in cooperation with the OPW, the implementation of the EU Flood Risk Directive (2007/60/EC), the Flood Risk Regulations (SI No. 122 of 2010) and the DEHLG/OPW publication The Planning System and Flood Risk Management Guidelines (2009) (and any updated/superseding legislation or policy guidance) and Department Circular PL2/2014 or any updated / superseding version.

#### ASP 67 Flood Risk Management and Assessment

It is a Policy Objective of the Council to comply with the requirements of the DoEHLG/OPW The Planning System and Flood Risk Management Guidelines for Planning Authorities and its accompanying Technical Appendices Document 2009 (including any updated/superseding documents). This will include the following:

a) Avoid, reduce and/or mitigate, as appropriate in accordance with the Guidelines;

b) Development proposals in areas where there is an identified or potential risk of flooding or that could give rise to a risk of flooding elsewhere will be required to carry out a Site-Specific Flood Risk Assessment, and justification test where appropriate, in accordance with the provisions of The Planning System and Flood Risk Management Guidelines 2009 (or any superseding document); Any flood risk assessment should include an assessment of the potential impacts of climate change, such as an increase in the extent or probability of flooding, and any associated measures necessary to address these impacts;

#### **Provision**

- c) Development that would be subject to an inappropriate risk of flooding or that would cause or exacerbate such a risk at other locations shall not normally be permitted;
- d) Galway County Council shall work with other bodies and organisations, as appropriate, to help protect critical infrastructure, including water and wastewater, within the County, from the risk of flooding.

#### ASP 68 Principles of Flood Risk Management Guidelines

The Council shall implement the key principles of flood risk management set out in the Flood Risk Management Guidelines as follows:

- a) Avoid development that will be at risk of flooding or that will increase the flooding risk elsewhere, where possible;
- b) Substitute less vulnerable uses, where avoidance is not possible; and,
- c) Mitigate and manage the risk, where avoidance and substitution are not possible.

Development should only be permitted in areas at risk of flooding when there are no alternative reasonable sites available in areas at lower risk that also meet the objectives of proper planning and sustainable development. Vulnerable development in areas which have the highest flood risk should be avoided and/or only considered in exceptional circumstances (through a prescribed Justification Test) if adequate land or sites are not available in areas which have a lower flood risk.

#### ASP 69 Surface Water Drainage and Sustainable Drainage Systems (SuDs)

Maintain and enhance, as appropriate, the existing surface water drainage system in Athenry. Ensure that new developments are adequately serviced with surface water drainage infrastructure and promote the use of Sustainable Drainage Systems in all new developments. Surface water runoff from development sites will be limited to pre-development levels and planning applications for new developments will be required to provide details of surface water drainage and Sustainable Drainage Systems proposals. To maximise the capacity of existing collection systems for foul water, the discharge of additional surface water to combined (foul and surface water) sewers is not permitted. Refer also to Section 3.5 of the accompanying SFRA, "Sustainable Urban Drainage Systems and Surface Water Guidance and Strategy"

#### ASP 70 Protection of Waterbodies and Watercourses

Protect waterbodies and watercourses within the County from inappropriate development, including rivers, streams, associated undeveloped riparian strips, wetlands and natural floodplains. This will include protection buffers in the riverine, wetland and coastal areas as appropriate. To contribute towards the protection and improvement of the status of surface and ground waters in accordance with the Water Framework Directive.

Applications for development under the Plan must demonstrate that the development proposal would not adversely affect a water body's ability to meet its objectives under the Water Framework Directive, individually as a result of the proposed development or cumulatively, in combination with other developments.

#### ASP 72 Flood Risk Assessment for Planning Applications and CFRAMS

Protect Flood Zone A and Flood Zone B from inappropriate development and direct developments/land uses into the appropriate Flood Zone in accordance with The Planning System and Flood Risk Management Guidelines for Planning Authorities 2009 (or any superseding document) and the guidance contained in Development Management Standards2 and 3. Site-specific Flood Risk Assessment (FRA) is required for all planning applications in areas at elevated risk of flooding, even for developments appropriate to the particular flood zone. The detail of these site-specific FRAs will depend on the level of risk and scale of development. A detailed site specific FRA should quantify the risks, the effects of selected mitigation and the management of any residual risks. The Council shall have regard to the results of any CFRAM Studies in the assessment of planning applications. Where a development/land use is proposed that is inappropriate within the Flood Zone, then the development proposal will need to be accompanied by a Development Management Justification Test in addition to the site-specific Flood Risk Assessment. In Flood Zone C, where the probability of flooding is low (less than 0.1%, Flood Zone C), site-specific Flood Risk Assessment may be required, and the developer should satisfy themselves that the probability of flooding is appropriate to the development being proposed.

#### ASP 73 Flood Risk Assessment and Climate Change

Flood Risk Assessment in Athenry shall provide information on the implications of climate change with regard to flood risk in relevant locations. The Flood Risk Management – Climate Change Sectoral Adaptation Plan 2019 shall be consulted with to this effect.

#### ASP 74 Western River Basin District Management Plan and Protection of Waters

Support the implementation of the relevant recommendations and measures as outlined in the Western River Basin Management Plan 2009-2015 or any other plan that may supersede same during the lifetime of this Local Area Plan. The development shall only be permitted where it can be clearly demonstrated that the proposal would not have an unacceptable impact on the water environment, including surface water, groundwater quality and quantity, river corridors and associated wetlands.

Galway County Council is statutorily obliged to prevent any further deterioration in the quality status of the waters in Athenry (Clarin River and the Clare River Drainage Area) and to ensure good quality status by 2021.

#### ASP 75 Flood Risk Assessment and Environmental Impact Assessment (EIA)

Flood risk may constitute a significant environmental effect of a development proposal that in certain circumstances may trigger a subthreshold EIA. FRA should therefore be an integral part of any EIA undertaken for projects within Athenry.

#### ASP 76 Flood Vulnerable Zones

It is a policy objective of the Council to ensure that applications pertaining to existing developments in flood vulnerable zones provide details of structural and non-structural risk management measures to include, but not be limited to specifications of the following – floor levels, internal layout, flood resilient construction, flood resistant construction, emergency response planning, access and egress during flood events.

#### ASP 77 Flood Risk Management

Ensure each flood risk management activity is examined to determine actions required to embed and provide for effective climate change adaptation as set out in the OPW Climate Change Sectoral Adaptation Plan for Flood Risk Management applicable at the time.

DM Guideline 1 Minimum Finished Floor Levels (FFL's)

DM Standard 2: Sustainable Drainage Systems (SuDS): Nature based Solutions to the Management of Rainwater and Surface Water Runoff in Urban Areas Best Practice Interim Guidance Document.

DM Standard 3: Flooding - Flood Zones and Appropriate Uses

#### 4.5 Justification Test

The levels of flood risk identified by the SFRA were a key informant of land uses in undeveloped areas in Flood Zones A and B. The Justification Test (including its various criteria – see **Appendix I**) is required to be passed for uses that would be otherwise considered inappropriate.

Only appropriate land uses are being proposed for previously undeveloped lands within Flood Zones A and B.

Potential conflict between zonings and *highly* and *less vulnerable* development will be avoided by applying the measures which have been integrated into the Plan, including those detailed above under Section 4 of this report.

Although Stage 3 detailed flood risk assessment has not been required for the Plan-preparation process, it may be required for individual projects following adoption of the Plan.

#### **Table 6 Justification Tests**

Site and Zoning in Draft Plan		Justification Test (Fails, if one	of the following fails; All must be passed for the test to be passed)	
Note that the meaning of zoning	Is the settlement	Is the zoning of the lands required to	SFRA recommendation integrated into the Plan for management of risk?	Overall
objectives has been influenced by the	targeted for growth	achieve the proper planning and sustainable		Result
SFRA process and these meanings	under the RSES, existing	development of the settlement?		
are explained in the Draft Plan	CDP and/or Draft CDP?	All sub-criteria9 must be satisfied		
(Previously developed) T Tourism at	Yes	This land use zoning proposal fulfils all sub-criteria	Yes, see provisions repeated in Section 4 of this report, including Local Area Plan DM Guideline 1	Pass
Caheroyn House		and would contribute towards overall sustainable,	(that includes requirements relating to Minimum Finished Floor Levels), DM Standard 2 (that	
		compact and balanced regional development by	includes requirements relating to Sustainable Drainage Systems), DM Standard 3 (that includes	
		inclusion as part of the Development Plan - as	requirements relating to Flooding Flood Zones and Appropriate Uses) and Policy Objective ASP 65	
		confirmed by the Planning Department.	Constrained Land Use and County Development Plan Policy Objective FL 14 Flood Vulnerable	
			Zones (which includes requirements relating to structural and non-structural risk management	
			measures e.g. floor levels, internal layout, flood resilient construction, flood resistant construction,	
(Decided to the Decided to	Ye.	The last transfer and Carlotte the transfer	emergency response planning, access and egress during flood events).	6
(Previously developed) R Residential	Yes	This land use zoning proposal fulfils all sub-criteria	Yes, see provisions repeated in Section 4 of this report, including Local Area Plan DM Guideline 1 (that includes requirements relating to Minimum Finished Floor Levels), DM Standard 2 (that	Pass
Existing to the east of Caheroyn Road		and would contribute towards overall sustainable, compact and balanced regional development by	includes requirements relating to Minimum Finished Floor Levels), DM Standard 2 (that includes requirements relating to Sustainable Drainage Systems), DM Standard 3 (that includes	
		inclusion as part of the Development Plan - as	requirements relating to Sustainable Diamage Systems), DM Standard 3 (trial includes requirements relating to Flooding Flood Zones and Appropriate Uses) and Policy Objective ASP 65	
		confirmed by the Planning Department.	Constrained Land Use and County Development Plan Policy Objective FL 14 Flood Vulnerable	
		committee by the Hamming Department.	Zones (which includes requirements relating to structural and non-structural risk management	
			measures e.g. floor levels, internal layout, flood resilient construction, flood resistant construction,	
			emergency response planning, access and egress during flood events).	
(Previously developed) C1 Town	Yes	This land use zoning proposal fulfils all sub-criteria	Yes, see provisions repeated in Section 4 of this report, including Local Area Plan DM Guideline 1	Pass
Centre to the west of Clarin River		and would contribute towards overall sustainable.	(that includes requirements relating to Minimum Finished Floor Levels), DM Standard 2 (that	
		compact and balanced regional development by	includes requirements relating to Sustainable Drainage Systems), DM Standard 3 (that includes	
		inclusion as part of the Development Plan - as	requirements relating to Flooding Flood Zones and Appropriate Uses) and Policy Objective ASP 65	
		confirmed by the Planning Department.	Constrained Land Use and County Development Plan Policy Objective FL 14 Flood Vulnerable	
			Zones (which includes requirements relating to structural and non-structural risk management	
			measures e.g. floor levels, internal layout, flood resilient construction, flood resistant construction,	
			emergency response planning, access and egress during flood events).	
(Previously developed) CF	Yes	This land use zoning proposal fulfils all sub-criteria	Yes, see provisions repeated in Section 4 of this report, including Local Area Plan DM Guideline 1	Pass
Community Facilities to the east of		and would contribute towards overall sustainable,	(that includes requirements relating to Minimum Finished Floor Levels), DM Standard 2 (that	
Clarin River		compact and balanced regional development by	includes requirements relating to Sustainable Drainage Systems), DM Standard 3 (that includes	
		inclusion as part of the Development Plan - as	requirements relating to Flooding Flood Zones and Appropriate Uses) and Policy Objective ASP 65	
		confirmed by the Planning Department.	Constrained Land Use and County Development Plan Policy Objective FL 14 Flood Vulnerable	
			Zones (which includes requirements relating to structural and non-structural risk management	
			measures e.g. floor levels, internal layout, flood resilient construction, flood resistant construction, emergency response planning, access and egress during flood events).	
(Previously developed) PU Public	Yes	This land use zoning proposal fulfils all sub-criteria	Yes, see provisions repeated in Section 4 of this report, including Local Area Plan DM Guideline 1	Pass
Utilities to north of R348	163	and would contribute towards overall sustainable,	(that includes requirements relating to Minimum Finished Floor Levels), DM Standard 2 (that	r a33
Canada to Horar or Noto		compact and balanced regional development by	includes requirements relating to willimfain Finished Floor Levelsy, DM Standard 2 (that includes requirements relating to Sustainable Drainage Systems), DM Standard 3 (that includes	
		inclusion as part of the Development Plan - as	requirements relating to Sastamable Brainage Systems), But Standard 5 (that includes requirements relating to Flooding Flood Zones and Appropriate Uses) and Policy Objective ASP 65	
		confirmed by the Planning Department.	Constrained Land Use and County Development Plan Policy Objective FL 14 Flood Vulnerable	
		zzmou by the rianiming bopartitions.	Zones (which includes requirements relating to structural and non-structural risk management	
			measures e.g. floor levels, internal layout, flood resilient construction, flood resistant construction,	
			emergency response planning, access and egress during flood events).	

<sup>&</sup>lt;sup>9</sup> (i) Is essential to facilitate regeneration and/or expansion of the centre of the urban settlement; (ii) Comprises significant previously developed and/or under-utilised lands; (iii) Is within or adjoining the core of an established or designated urban settlement; (iv) Will be essential in achieving compact and sustainable urban growth; and (v) There are no suitable alternative lands for the particular use or development type, in areas at lower risk of flooding within or adjoining the core of the urban settlement.

#### Strategic Flood Risk Assessment for the Draft Athenry Local Area Plan 2024-2030

Site and Zoning in Draft Plan	Justification Test (Fails, if one of the following fails; All must be passed for the test to be passed)				
Note that the meaning of zoning objectives has been influenced by the SFRA process and these meanings are explained in the Draft Plan	Is the settlement targeted for growth under the RSES, existing CDP and/or Draft CDP?	Is the zoning of the lands required to achieve the proper planning and sustainable development of the settlement?  All sub-criteria9 must be satisfied	SFRA recommendation integrated into the Plan for management of risk?	Overall Result	
Lands to the west and north of Athenry Castle zoned "T Tourism"	Yes	No	Yes, see provisions repeated in Section 4 of this report, including Local Area Plan DM Guideline 1 (that includes requirements relating to Minimum Finished Floor Levels), DM Standard 2 (that includes requirements relating to Sustainable Drainage Systems), DM Standard 3 (that includes requirements relating to Flooding Flood Zones and Appropriate Uses) and Policy Objective ASP 65 Constrained Land Use and County Development Plan Policy Objective FL 14 Flood Vulnerable Zones (which includes requirements relating to structural and non-structural risk management measures e.g. floor levels, internal layout, flood resilient construction, flood resistant construction, emergency response planning, access and egress during flood events) and the following clarifications to the meanings of Land Use Zoning Objectives under "General Notes on Land Use Zoning Matrix" at Table 1.7.1 "Land Use Matrix" of the Plan:  6. *1 T, OS, CF and C2 – See also Flood Risk Management, Policy Objectives below and DM Standard 68 of the GCDP 2022 - 2028.  Notwithstanding the Open Space/Recreation and Amenity zoning, this zone's proposed uses must comply with The Planning System & Flood Risk Guidelines (2009) (or updated). A Justification Test may be required as set out in said guidelines.  1. Uses for lands to the west and north of Athenry Castle zoned "T Tourism" shall be limited in areas at elevated risk of flooding, as per the Flood Risk Management Guidelines, as follows;  a. In Flood Zone A, uses shall be limited to water compatible uses; b. In Flood Zone B, uses shall be limited to less-vulnerable and water compatible uses (as per the Flood Risk Management Guidelines);  These limitations shall take primacy over any related provision relating to the land use zoning matrix.	FAIL	
Lands to north of R348 zoned "CF Community Facilities"	Yes	No	Yes, see provisions repeated in Section 4 of this report, including Local Area Plan DM Guideline 1 (that includes requirements relating to Minimum Finished Floor Levels), DM Standard 2 (that includes requirements relating to Sustainable Drainage Systems), DM Standard 3 (that includes requirements relating to Flooding Flood Zones and Appropriate Uses) and Policy Objective ASP 65 Constrained Land Use and County Development Plan Policy Objective FL 14 Flood Vulnerable Zones (which includes requirements relating to structural and non-structural risk management measures e.g. floor levels, internal layout, flood resilient construction, flood resistant construction, emergency response planning, access and egress during flood events) and the following clarifications to the meanings of Land Use Zoning Objectives under "General Notes on Land Use Zoning Matrix" at Table 1.7.1 "Land Use Matrix" of the Plan:  6. *I T, OS, CF and C2 – See also Flood Risk Management, Policy Objectives below and DM Standard 68 of the GCDP 2022 - 2028.  Notwithstanding the Open Space/Recreation and Amenity zoning, this zone's proposed uses must comply with The Planning System & Flood Risk Guidelines (2009) (or updated). A Justification Test may be required as set out in said guidelines.  11. Use for land to north of R348 zoned "CF Community Facilities" shall be limited in areas at elevated risk of flooding, as per the Flood Risk Management Guidelines, as follows:  • In Flood Zone B, uses shall be limited to less vulnerable and water compatible uses (as per the Flood Risk Management Guidelines);  These limitations shall take primacy over any related provision relating to the land use zoning matrix.	FAIL	

#### Strategic Flood Risk Assessment for the Draft Athenry Local Area Plan 2024-2030

Site and Zoning in Draft Plan	Justification Test (Fails, if one of the following fails; All must be passed for the test to be passed)				
Note that the meaning of zoning	Is the settlement	Is the zoning of the lands required to	SFRA recommendation integrated into the Plan for management of risk?	Overall	
objectives has been influenced by the	targeted for growth	achieve the proper planning and sustainable	, and the second	Result	
SFRA process and these meanings	under the RSES, existing	development of the settlement?			
are explained in the Draft Plan	CDP and/or Draft CDP?	All sub-criteria9 must be satisfied			
Lands to north of R348 zoned "C2 Commercial/Mixed Uses"	Yes	No	Yes, see provisions repeated in Section 4 of this report, including Local Area Plan DM Guideline 1 (that includes requirements relating to Minimum Finished Floor Levels), DM Standard 2 (that includes requirements relating to Sustainable Drainage Systems), DM Standard 3 (that includes requirements relating to Flooding Flood Zones and Appropriate Uses) and Policy Objective ASP 65 Constrained Land Use and County Development Plan Policy Objective FL 14 Flood Vulnerable Zones (which includes requirements relating to structural and non-structural risk management measures e.g. floor levels, internal layout, flood resilient construction, flood resistant construction, emergency response planning, access and egress during flood events) and the following clarifications to the meanings of Land Use Zoning Objectives under "General Notes on Land Use Zoning Matrix" at Table 1.7.1 "Land Use Matrix" of the Plan:  6. *I T, OS, CF and C2 – See also Flood Risk Management, Policy Objectives below and DM Standard 68 of the GCDP 2022 - 2028.  Notwithstanding the Open Space/Recreation and Amenity zoning, this zone's proposed uses must comply with The Planning System & Flood Risk Guidelines (2009) (or updated). A Justification Test may be required as set out in said guidelines.  III. Uses for lands to north of R348 zoned "C2 Commercial/Mixed Uses" shall be limited in areas at elevated risk of flooding, as per the Flood Risk Management Guidelines, as follows:  In Flood Zone A, uses shall be limited to water compatible uses;  In Flood Zone B, uses shall be limited to less vulnerable and water compatible uses (as per the Flood Risk Management Guidelines);  These limitations shall take primacy over any related provision relating to the land use zoning matrix.	FAIL	
Lands to the immediate east of the existing Clarin Crescent housing estate and north of the rail line zoned Industrial (I)	Yes	No	Yes, see provisions repeated in Section 4 of this report, including Local Area Plan DM Guideline 1 (that includes requirements relating to Minimum Finished Floor Levels), DM Standard 2 (that includes requirements relating to Sustainable Drainage Systems), DM Standard 3 (that includes requirements relating to Flooding Flood Zones and Appropriate Uses) and Policy Objective ASP 65 Constrained Land Use and County Development Plan Policy Objective FL 14 Flood Vulnerable Zones (which includes requirements relating to structural and non-structural risk management measures e.g. floor levels, internal layout, flood resilient construction, flood resistant construction, emergency response planning, access and egress during flood events).	FAIL <sup>10</sup>	

<sup>&</sup>lt;sup>10</sup> Following the updating of Flood Zones (to take account of, inter alia, new information provided in submissions from residents, including photographs of surface water across the subject site, and topographical mapping), Members rejected advice to amend zoning of this site from Industrial.

## **Section 5 Conclusion**

Galway County Council has prepared a new Draft Local Area Plan (LAP) for Athenry under the Planning and Development Act 2000 (as amended). The Plan sets out an overall strategy for the proper planning and sustainable development over the years 2024-2030.

The LAP should be read in conjunction with the Galway County Development Plan 2022-2028, which sets out the overarching development strategy for the County. Where conflicting objectives arise between the County Development Plan and the LAP, the objectives of the relevant County Development Plan shall take precedence.

The general development management standards, zoning matrix/descriptions and policies and objectives in the County Development Plan (including provisions relating to flood risk management and drainage) can be applied to the Plan area, while additional policies and objectives that are specific to Athenry are included in the LAP.

In addition, land use zoning contained within the Draft Plan has been informed by the SFRA process and associated delineation of flood risk zones. The detailed Plan preparation process undertaken by the Planning Department combined with specialist input from the SFRA process facilitated zoning that helps to avoid inappropriate development being permitted in areas of high flood risk.

# Appendix I: Summary of the requirements of the Flood Guidelines for land uses in Flood Zones

Requirements relating to land uses in Flood Zones as set out in the Department of Environment, Heritage and Local Government (DEHLG) and Office of Public Works (OPW) 2009 Flood Guidelines (including at Chapter 3 Principles and Key Mechanisms and Chapter 5 Flooding and Development Management) and Departmental Circular PL2/2014 should be adhered to.

#### - The Sequential Approach, including the Justification test -

The key principles of the Guidelines' risk-based sequential approach (see Figure 1) are:

- Avoid development in areas at risk of flooding. If this is not possible, consider substituting a land
  use that is less vulnerable to flooding. Only when both avoidance and substitution cannot take
  place should consideration be given to mitigation and management of risks.
- Inappropriate types of development that would create unacceptable risks from flooding should not be planned for or permitted.
- Exceptions to the restriction of development due to potential flood risks are provided for through the use of a Justification Test, where the planning need and the sustainable management of flood risk to an acceptable level must be demonstrated.

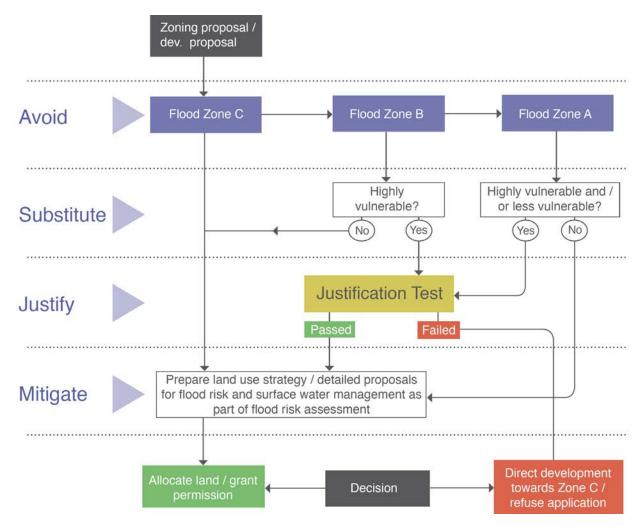


Figure 1 Sequential Approach Process<sup>11</sup>

In summary, the **planning implications** for each of the flood zones are:

**Zone A** - High probability of flooding. Most types of development would be considered inappropriate in this zone. Development in this zone should be avoided and/or only considered in exceptional circumstances, such as in city and town centres, or in the case of essential infrastructure that cannot be located elsewhere, and where the Justification Test has been applied. Only water-compatible development, such as docks and marinas, dockside activities that require a waterside location, amenity open space, outdoor sports and recreation, would be considered appropriate in this zone.

**Zone B** - Moderate probability of flooding. Highly vulnerable development, such as hospitals, residential care homes, Garda, fire and ambulance stations, dwelling houses and primary strategic transport and utilities infrastructure, would generally be considered inappropriate in this zone, unless the requirements of the Justification Test can be met. Less vulnerable development, such as retail, commercial and industrial uses, sites used for short-let for caravans and camping and secondary strategic transport and utilities infrastructure, and water-compatible development might be considered appropriate in this zone. In general however, less vulnerable development should only be considered in this zone if adequate lands or sites are not available in Zone C and subject to a flood risk assessment to the appropriate level of detail to demonstrate that flood risk to and from the development can or will adequately be managed.

**Zone C -** Low probability of flooding. Development in this zone is appropriate from a flood risk perspective (subject to assessment of flood hazard from sources other than rivers and the coast) but

<sup>&</sup>lt;sup>11</sup> Flood Zone C covers all areas outside of Zones A and B

would need to meet the normal range of other proper planning and sustainable development considerations.

Table 7 overleaf classifies the vulnerability of different types of development while Table 7 identifies the appropriateness of development belonging to each vulnerability class within each of the flood zones as well as identifying what instances in which the Justification Test should be undertaken. Inappropriate development that does not meet the criteria of the Justification Test should not be considered at the plan-making stage or approved within the development management process.

Table 7 Classification of vulnerability of different types of development

Vulnerability	cation of vulnerability of different types of development  Land uses and types of development which include*:			
class	Land uses and types of development which include:			
Highly vulnerable development	Garda, ambulance and fire stations and command centres required to be operational during flooding;			
(including	Hospitals;			
essential infrastructure)	Emergency access and egress points;			
iiiiastiuctuie)	Schools;			
	Dwelling houses, student halls of residence and hostels;			
	Residential institutions such as residential care homes, children's homes and social services homes;			
	Caravans and mobile home parks;			
	Dwelling houses designed, constructed or adapted for the elderly or, other people with impaired mobility; and			
	Essential infrastructure, such as primary transport and utilities distribution, including electricity generating power stations and sub-stations, water and sewage treatment, and potential significant sources of pollution (SEVESO sites, IPPC sites, etc.) in the event of flooding.			
Less vulnerable	Buildings used for: retail, leisure, warehousing, commercial, industrial and non-residential institutions;			
development	Land and buildings used for holiday or short-let caravans and camping, subject to specific warning and evacuation plans;			
	Land and buildings used for agriculture and forestry;			
	Waste treatment (except landfill and hazardous waste);			
	Mineral working and processing; and			
	Local transport infrastructure.			
Water-	Flood control infrastructure;			
compatible development	Docks, marinas and wharves;			
development	Navigation facilities;			
	Ship building, repairing and dismantling, dockside fish processing and refrigeration and compatible activities requiring a waterside location;			
	Water-based recreation and tourism (excluding sleeping accommodation);			
	Lifeguard and coastguard stations;			
	Amenity open space, outdoor sports and recreation and essential facilities such as changing rooms; and			
	Essential ancillary sleeping or residential accommodation for staff required by uses in this category (subject to a specific warning and evacuation plan).			
*Uses not listed here should be considered on their own merits				

Table 8 Vulnerability Classes and Flood Zones					
	Flood Zone A	Flood Zone B	Flood Zone C		
Highly vulnerable development (including essential infrastructure)	Justification Test	Justification Test	Appropriate		
Less vulnerable development	Justification Test	Appropriate	Appropriate		
Water-compatible development	Appropriate	Appropriate	Appropriate		

The **Justification Test** which is referred to as part of the Sequential Approach is an assessment of whether a development proposal within an area at risk of flooding meets specific criteria for proper planning and sustainable development and demonstrates that it will not be subject to unacceptable risk nor increase flood risk elsewhere. The Justification Test should be applied only where development is within flood risk areas that would be defined as inappropriate under the screening test of the sequential risk based approach outlined above. This Justification Test is shown below.

Where, as part of the preparation and adoption or variation and amendment of a development/local area plan¹, a planning authority is considering the future development of areas in an urban settlement that are at moderate or high risk of flooding, for uses or development vulnerable to flooding that would generally be inappropriate as set out in Table 3.2, all of the following criteria must be satisfied:

- The urban settlement is targeted for growth under the National Spatial Strategy, regional planning guidelines, statutory plans as defined above or under the Planning Guidelines or Planning Directives provisions of the Planning and Development Act, 2000, as amended.
- 2 The zoning or designation of the lands for the particular use or development type is required to achieve the proper planning and sustainable development of the urban settlement and, in particular:
  - Is essential to facilitate regeneration and/or expansion of the centre of the urban settlement<sup>2</sup>;
  - (ii) Comprises significant previously developed and/or under-utilised lands;
  - (iii) Is within or adjoining the core<sup>3</sup> of an established or designated urban settlement;
  - (iv) Will be essential in achieving compact and sustainable urban growth; and
  - (v) There are no suitable alternative lands for the particular use or development type, in areas at lower risk of flooding within or adjoining the core of the urban settlement.
- A flood risk assessment to an appropriate level of detail has been carried out as part of the Strategic Environmental Assessment as part of the development plan preparation process, which demonstrates that flood risk to the development can be adequately managed and the use or development of the lands will not cause unacceptable adverse impacts elsewhere.
  - N.B. The acceptability or otherwise of levels of any residual risk should be made with consideration for the proposed development and the local context and should be described in the relevant flood risk assessment.

Figure 2 Justification Test 12

<sup>&</sup>lt;sup>12</sup> Footnotes: <sup>1</sup> Including Strategic Development Zones and Section 25 Schemes in the area of the Dublin Docklands Development Authority <sup>2</sup>In the case of Gateway planning authorities, where a number of strategic growth centres have been identified within the overall area of the authority, the Justification Test may be applied for vulnerable development within each centre. <sup>3</sup> See definition of the core of an urban settlement in Glossary of Terms. <sup>4</sup> This criterion may be set aside where section 4.27b applies.

## Appendix II: Selection of Flood Risk Indicator Mapping and Flood Zone Mapping



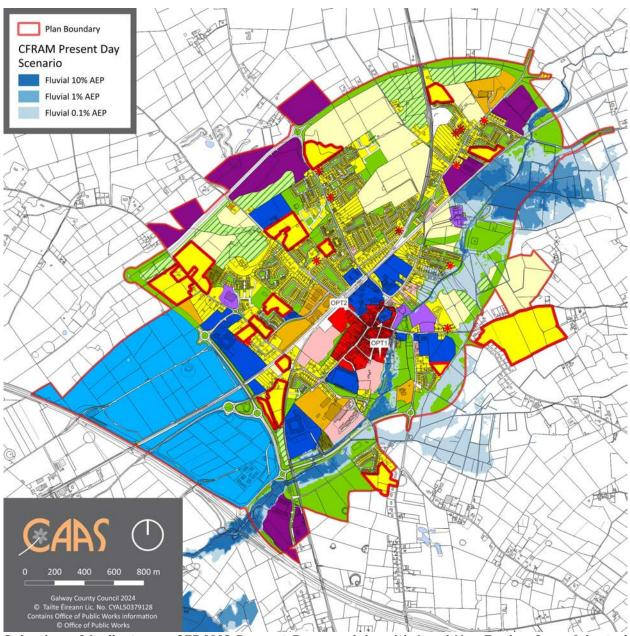
**Selection of Indicators – NIFM Present Day** 



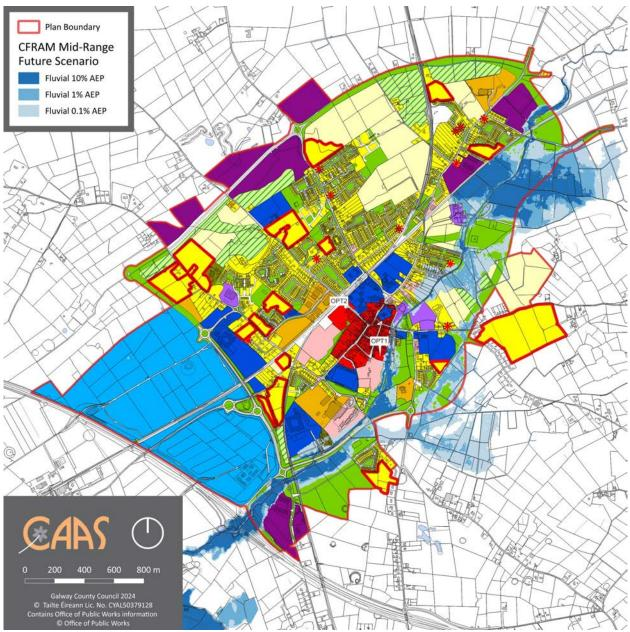
**Selection of Indicators – NIFM Mid-Range Future Scenario** 



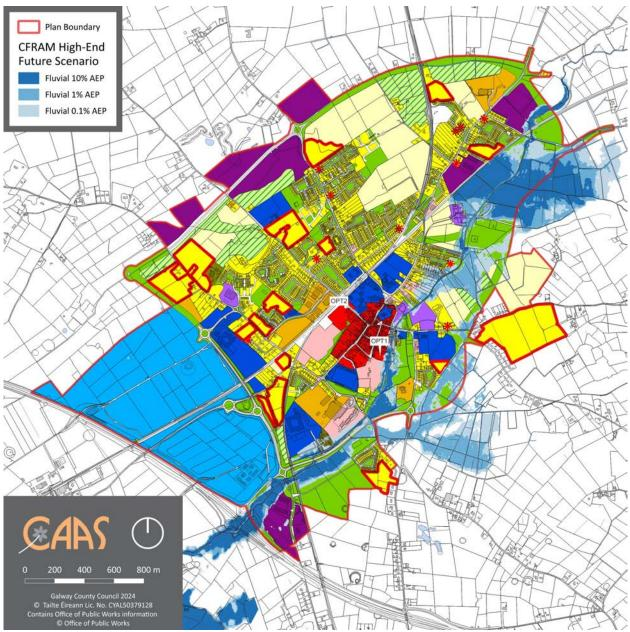
Selection of Indicators – NIFM High-End Future Scenario



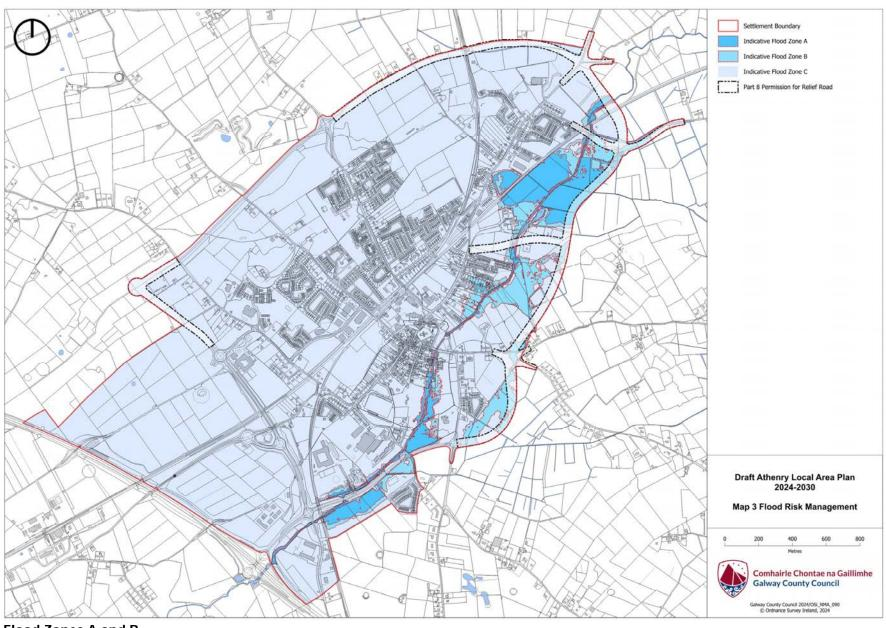
Selection of Indicators – CFRAMS Present Day overlain with Land Use Zoning from Adopted Plan



Selection of Indicators – CFRAMS Mid-Range overlain with Land Use Zoning from Adopted Plan



Selection of Indicators – CFRAMS High End overlain with Land Use Zoning from Adopted Plan



Flood Zones A and B